



Learn about how the United States was divided into five regions!

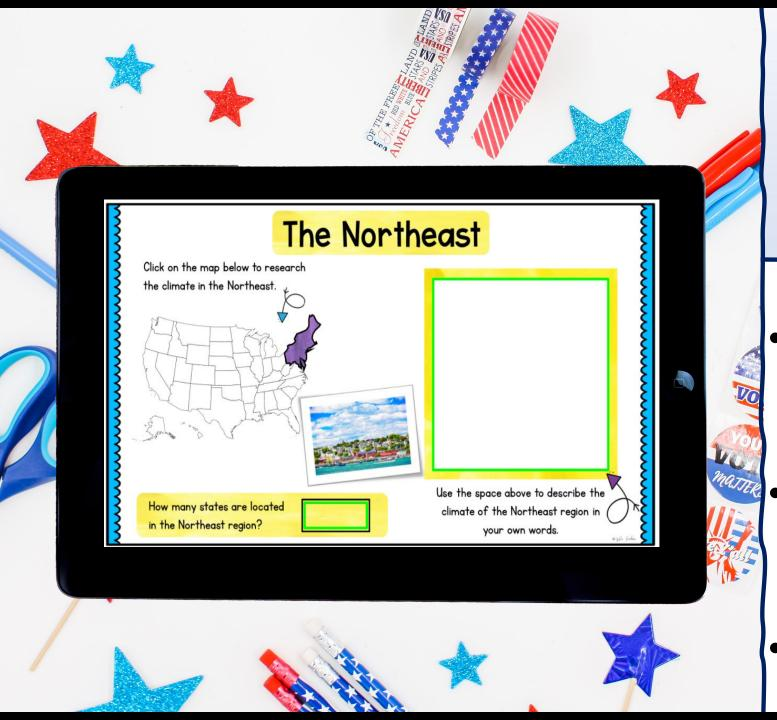
- Read a short passage about the division of the regions
- Discover the features that distinguish one region from another

Travel to each region and build your own map to show your progress!

Collect a map piece from each of the five regions:

- I. Northeast
- 2. Southeast
- 3. Midwest
- 4. Southwest
- 5. West



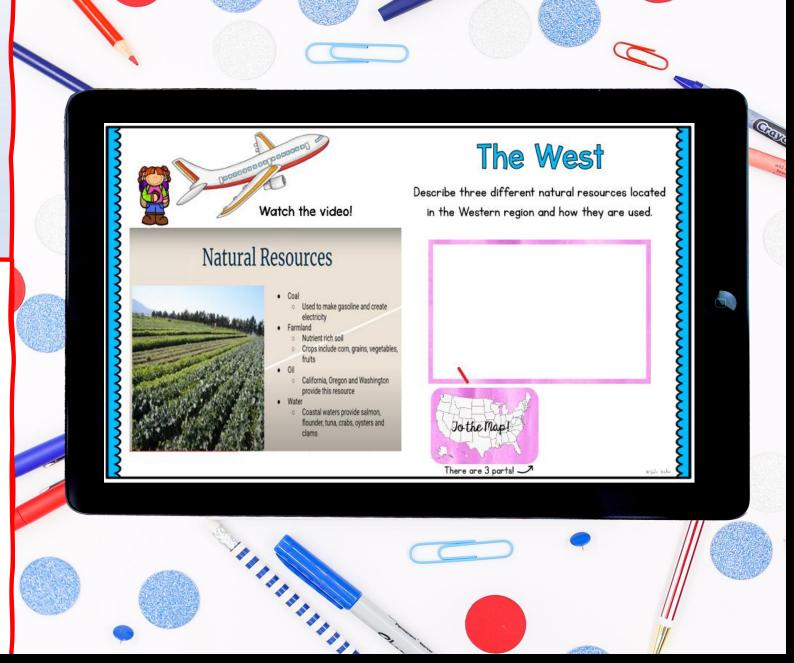


Discover the unique traits that make the Northeast different from the rest!

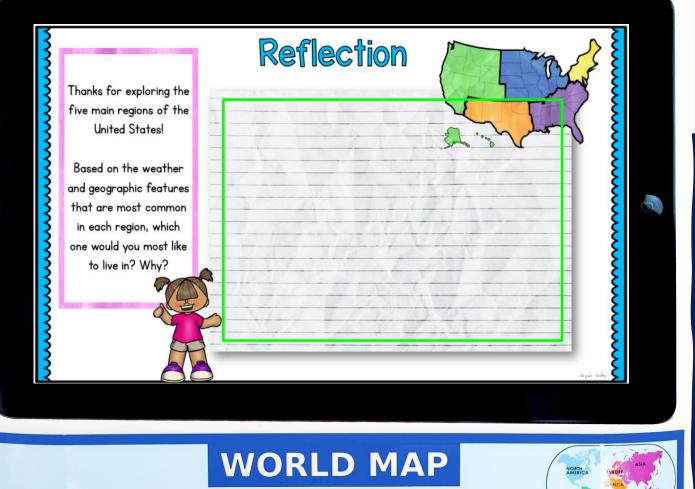
- Determine how many states
 make up this region
 - Explore the climate of the Northeast
- Show what you've learned!

Take a journey out West and explore its features!

- View the video to reveal the natural resources in the West
- Discover how these resources found in the West are used







ARCTIC

Reflect on your learning and journal about your favorite region!

- Practice critical thinking skills to reflect on the knowledge gained
- Use evidence from the virtual field trip to describe your favorite region!

Suggested Uses

Officemate

- Assign in Google
 Classroom or SeeSaw
- Whole Class Activity
- Small groups or center
- Early Finisher
- Incentive or Fun Friday

Google Slides and SeeSaw



